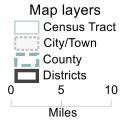


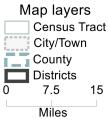


Field	Value
District	1
Population	101844
Deviation	-3,669
% Deviation	-3.48%





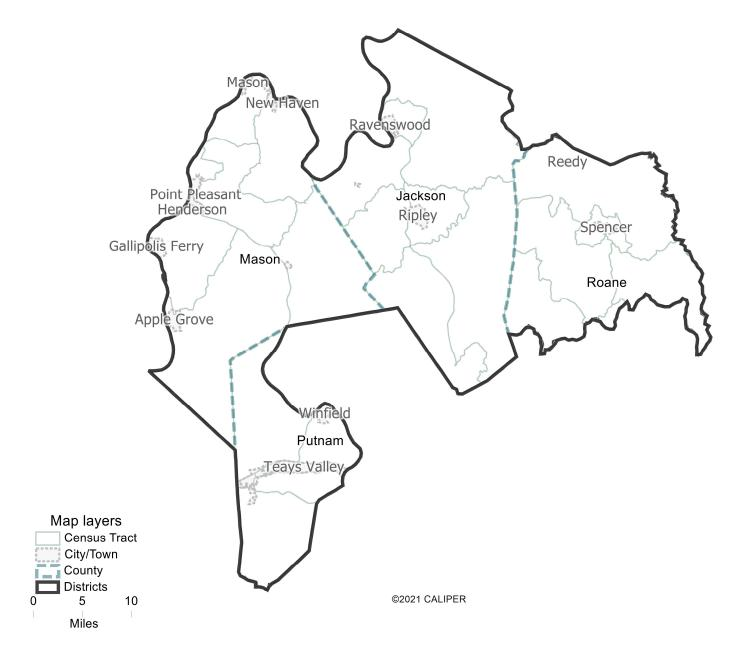
Field	Value
District	2
Population	110113
Deviation	4,600
% Deviation	4.36%



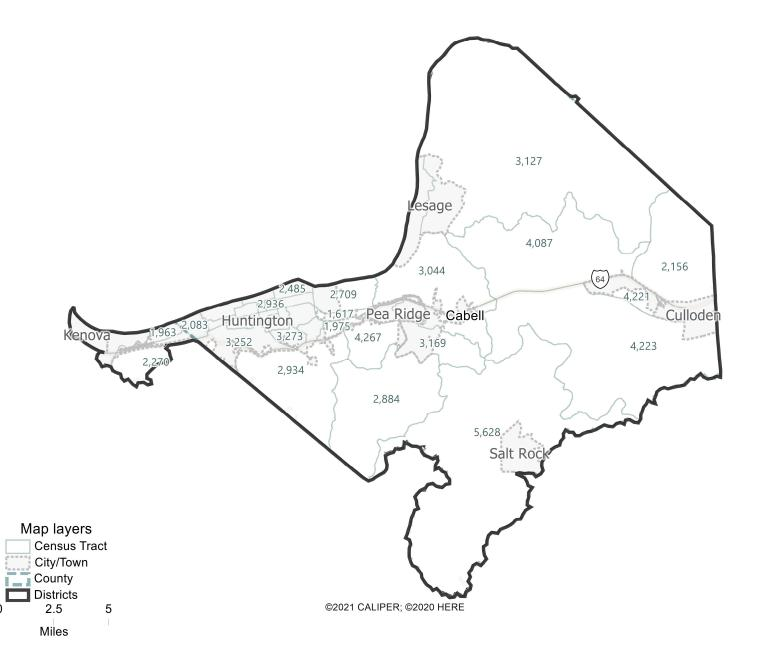


Field	Value
District	3
Population	103372
Deviation	-2,141
% Deviation	-2.03%

Map layers
Census Tract
City/Town
County
Districts
5 10
Miles

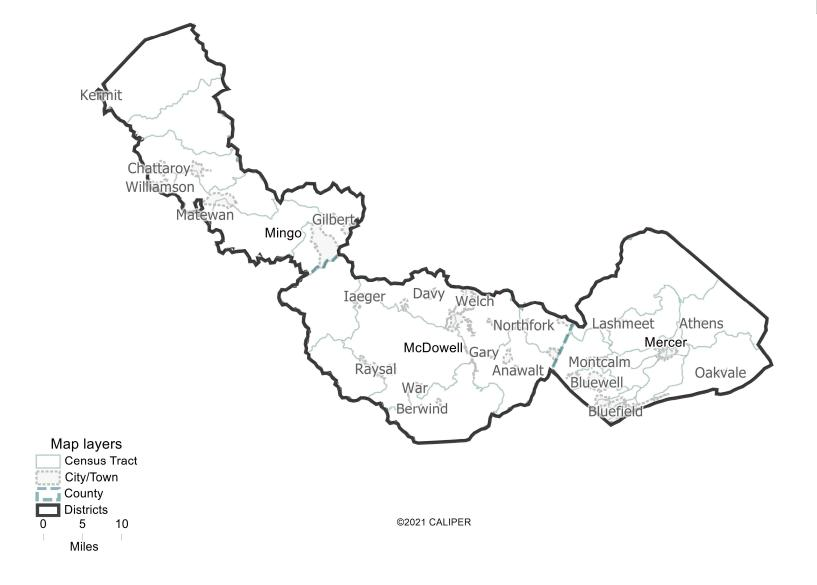


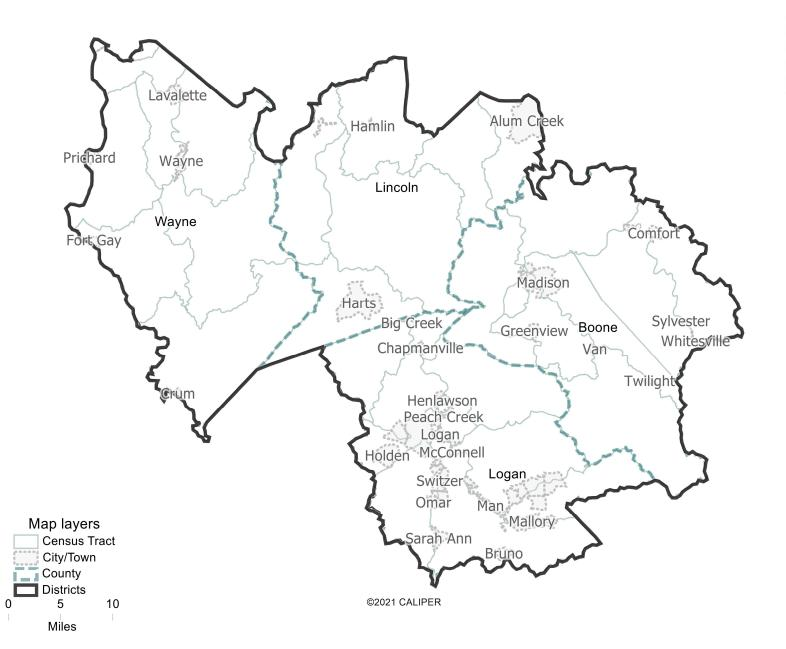
Field Val	lue
District	4
Population 1041	73
Deviation -1,3	40
% Deviation -1.27	7%



Field	Value
District	5
Population	104177
Deviation	-1,336
Deviation	-1.27%

Field	Value
District	6
Population	102343
Deviation	-3,170
% Deviation	-3%

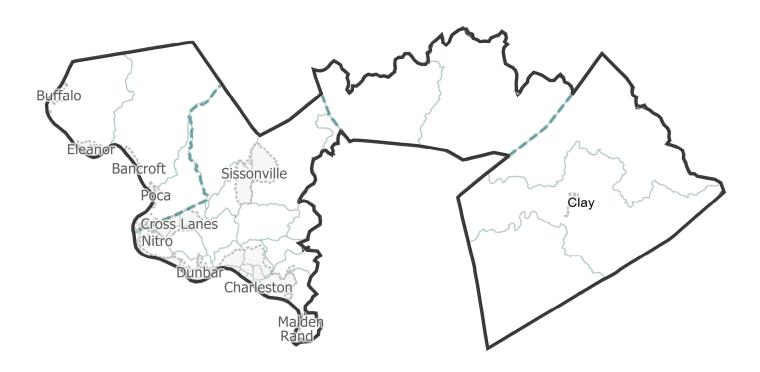


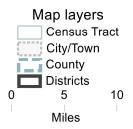


Value	Field
7	District
103994	Population
-1,519	Deviation
-1.44%	% Deviation

District: 8

Field	Value
District	8
Population	106664
Deviation	1,151
% Deviation	1.09%



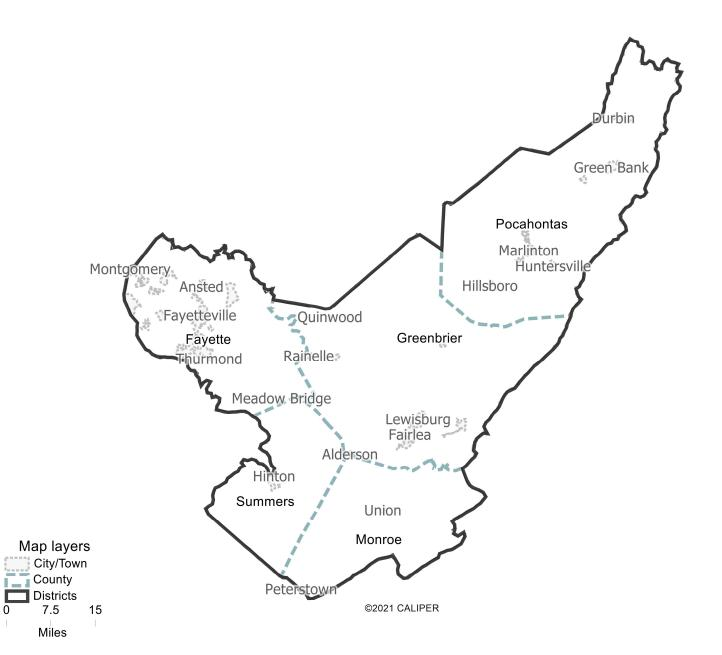


©2021 CALIPER



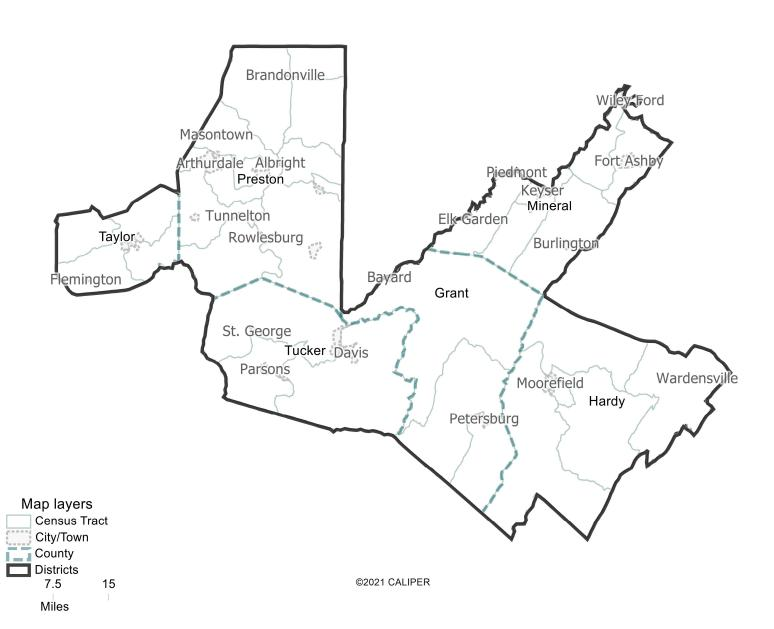
Field	Value
District	9
Population	101385
Deviation	-4,128
% Deviation	-3.91%

District: 10



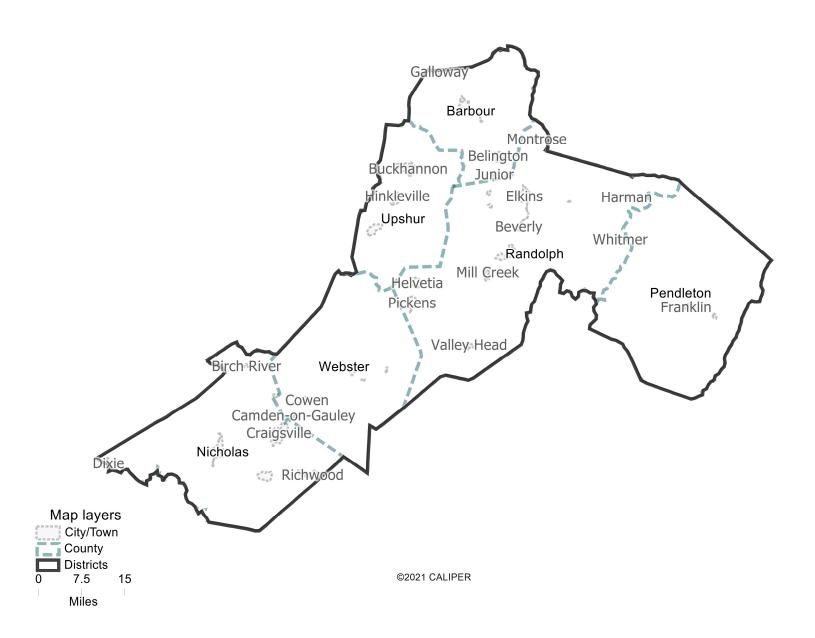
Field	Value
District	10
Population	101043
Deviation	-4,470
% Deviation	-4.24%

District: 11



Field	Value
District	11
Population	109896
Deviation	4,383
% Deviation	4.15%

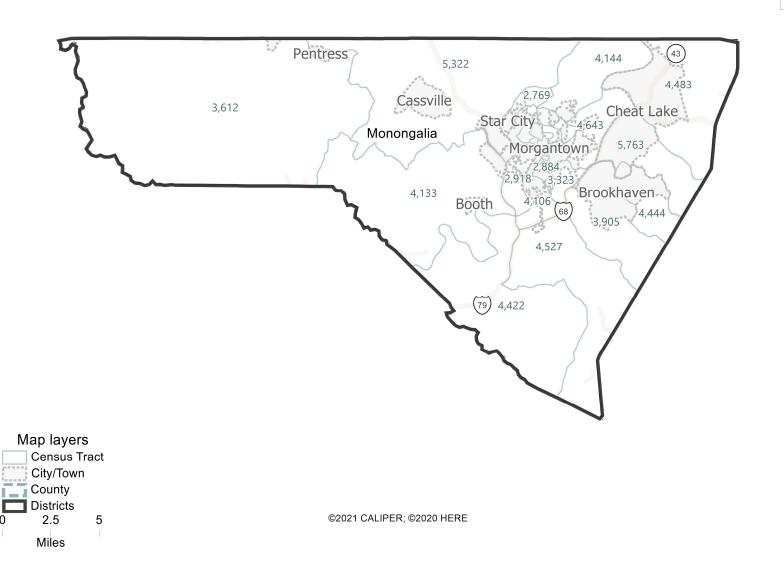
District: 12

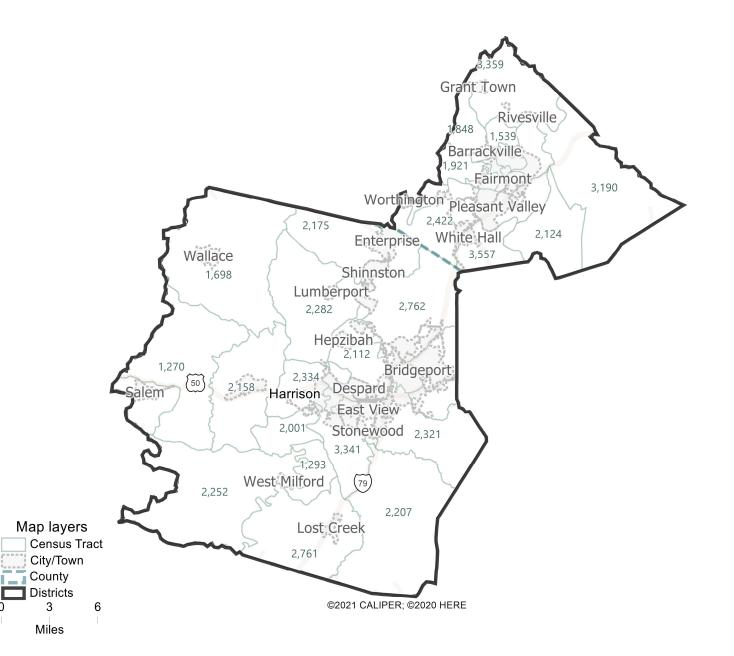


Field	Value
District	12
Population	106338
Deviation	825
% Deviation	0.78%

District: 13

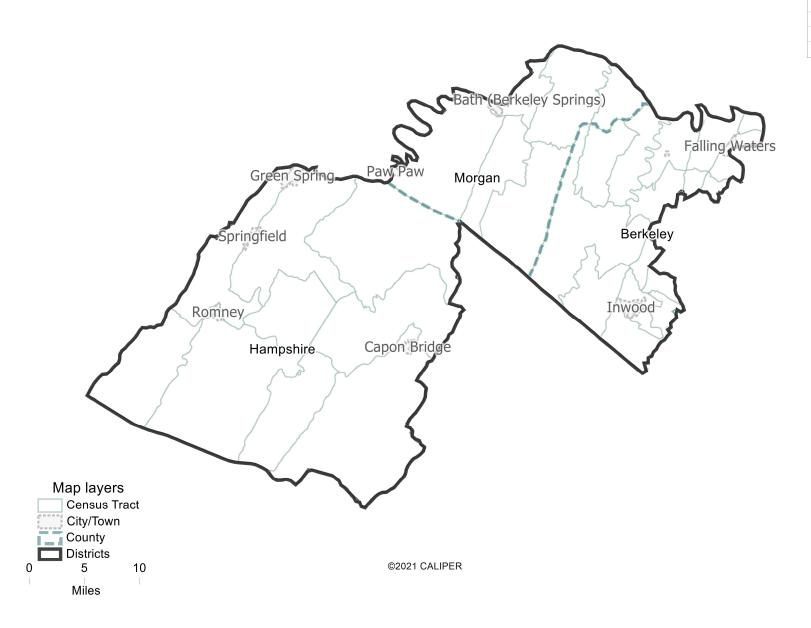
Field	Value
District	13
Population	105822
Deviation	309
% Deviation	0.29%



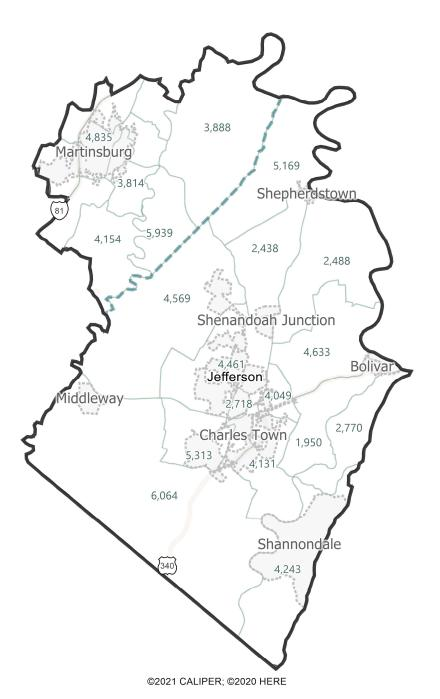


Field	Value
District	14
Population	110734
Deviation	5,221
% Deviation	4.95%

District: 15



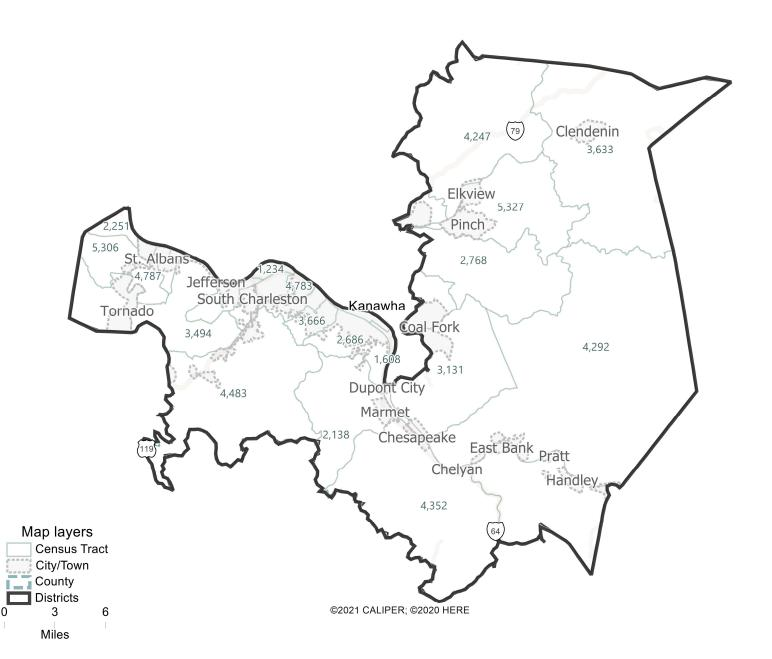
Field	Value
District	15
Population	109258
Deviation	3,745
% Deviation	3.55%



Field	Value
District	16
Population	110675
Deviation	5,162
% Deviation	4.89%

Map layers
Census Tract
City/Town
County
Districts
2.5 5
Miles

District: 17



Field	Value
District	17
Population	101885
Deviation	-3,628
% Deviation	-3.44%